

General Certificate of Secondary Education Higher Tier June 2010

Geography (Specification A)

40301H

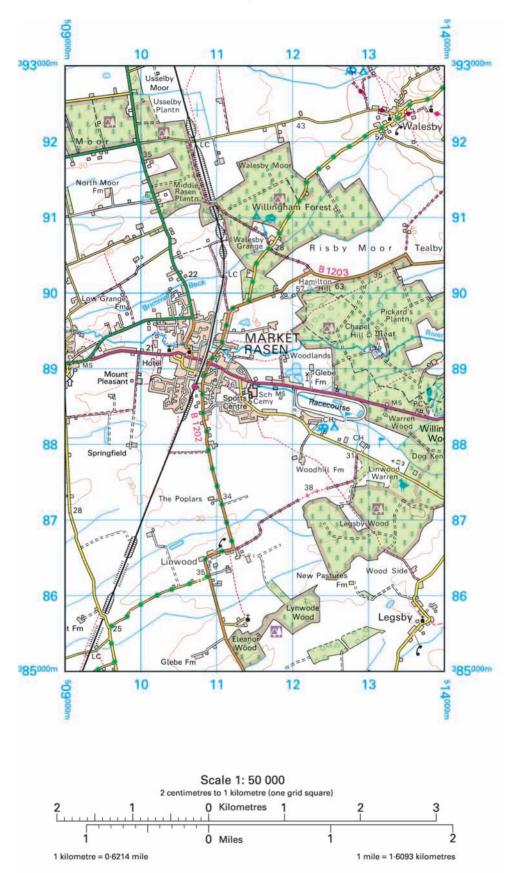
Unit 1 Physical Geography

Insert

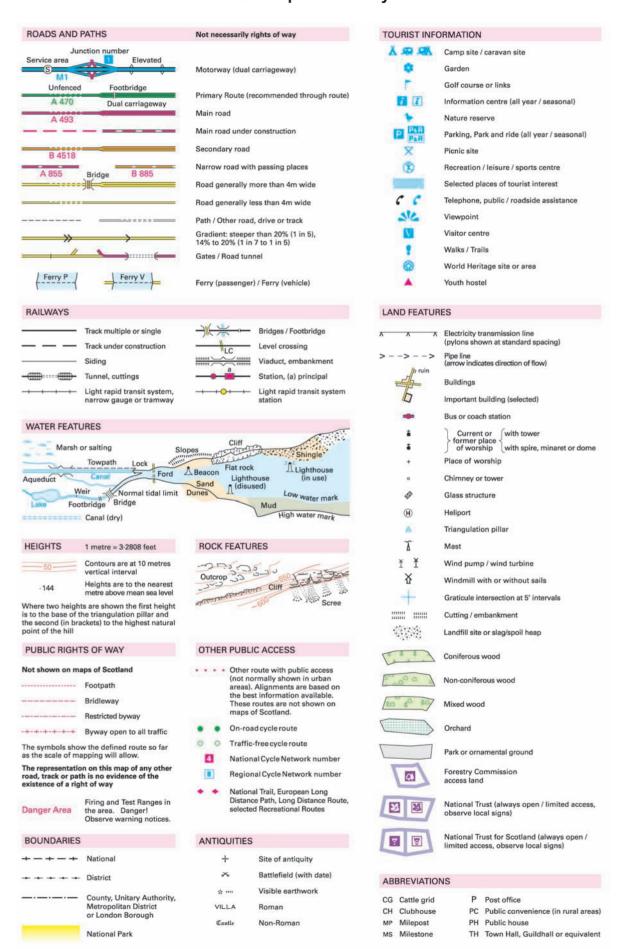
Page 3 is a perforated sheet showing the legend for the OS map extracts. Detach page 3 and use when referring to the OS map extracts.

Insert to June 2010/40301H 6/6/6/ M/40301H

Figure 2



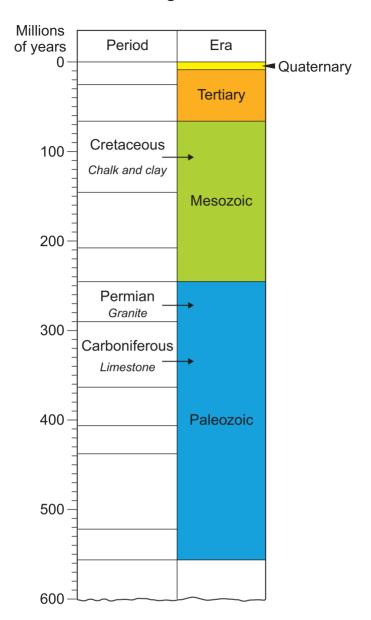
OS Map Extract Key



INSERT TO M/Jun10/40301H Turn over ▶

This page is intentionally blank


Figure 4



INSERT TO M/Jun10/40301H

Turn over ▶

Figure 5



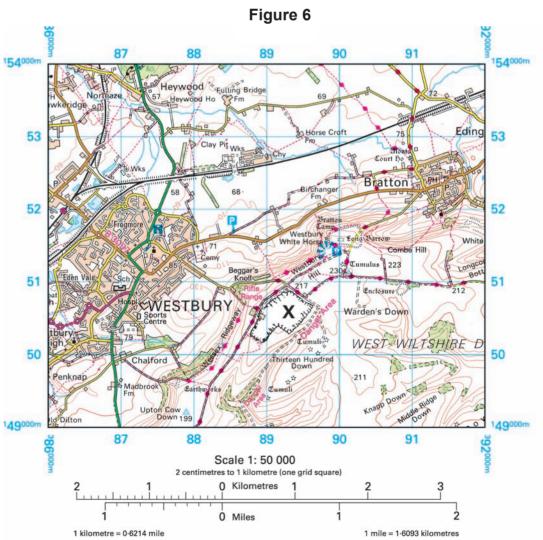


Figure 7

Mean temperature (°C) July average, 1971-2000

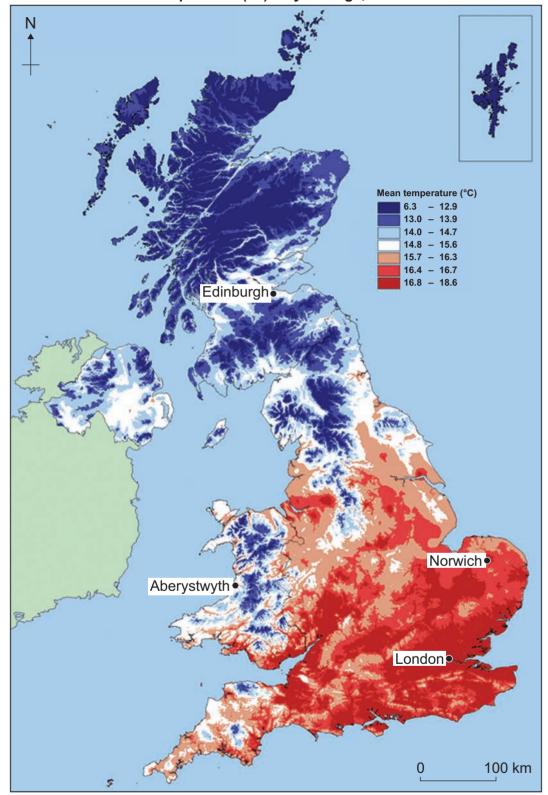


Figure 8

June 2007 was the wettest month recorded in Yorkshire since 1882 (over 250 mm) and May, June and July were the wettest since records began in 1760. On 25 June, a depression became slow moving over the UK, giving a long period of heavy rain across Lincolnshire, Yorkshire and the Midlands, which led to widespread flooding. Previous heavy rain (over 80 mm) had occurred on 14/15 June, leaving soils saturated and causing some localised flooding. Further rain occurred on 20/23/24 June. On 25 June, 110 mm of rain fell in 24 hours, so drains overflowed and flooded low-lying districts of the city.

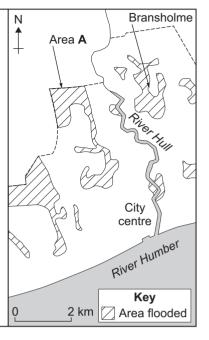
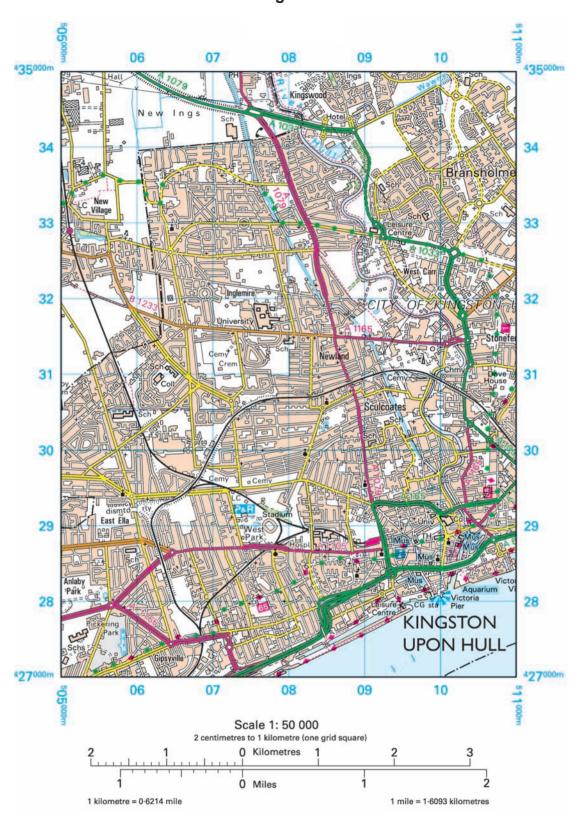


Figure 9



INSERT TO M/Jun10/40301H Turn over ▶

Figure 12

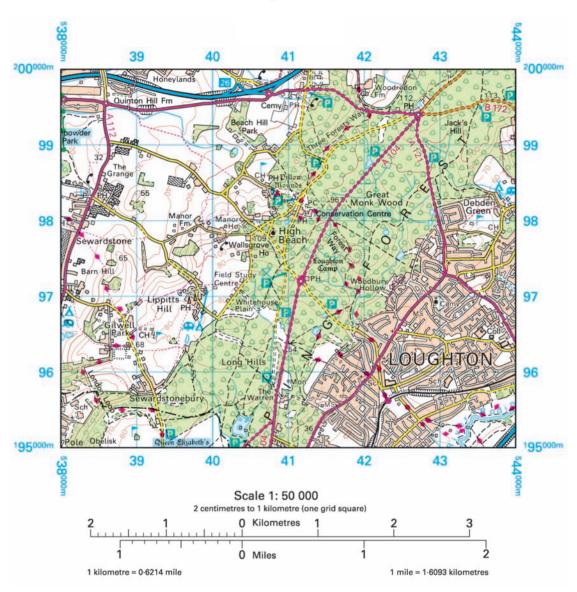


Figure 13a



Figure 13b



INSERT TO M/Jun10/40301H

Turn over ▶

Figure 15


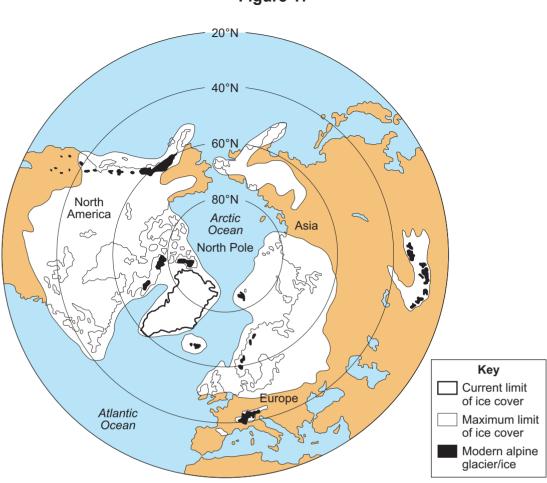


Figure 17



INSERT TO M/Jun10/40301H

Turn over ▶

Figure 19

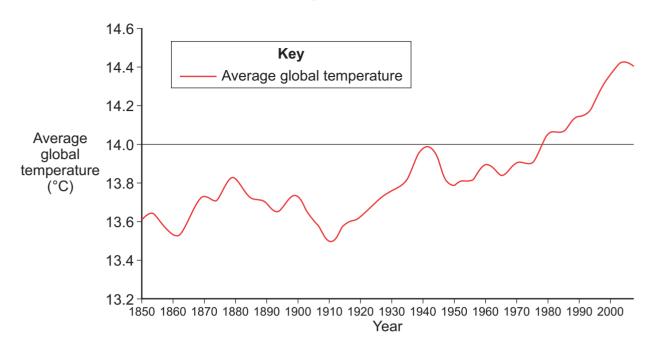


Figure 20



There is no source material printed on this page

ACKNOWLEDGEMENT OF COPYRIGHT-HOLDERS AND PUBLISHERS

Permission to reproduce all copyright material has been applied for. In some cases, efforts to contact copyright-holders have been unsuccessful and AQA will be happy to rectify any omissions of acknowledgements in future papers if notified.

- Figure 2: Figure 6, Figure 9, Figure 12: Reproduced by kind permission of Ordnance Survey on behalf of HMSO. © Crown copyright 2009. All rights reserved. Ordnance Survey Licence number 100041328
- Figure 5: J CANAVAN
- Figure 7: © Crown copyright 2000, the Met Office
- Figure 8: Reproduced with the permission of Nelson Thornes Ltd from Geofile Online, Geofile 27, Issue 1, first published September 2008.
- Figure 13a: www.outdoor-weblog.com/imgname--death_valley_land_of_extremes_part_four
- $Figure~13b:~www.spleen-me.com/gallery2/v/DeathValley08/Ubehebe/DSC_2030.jpg.html$
- Figure 15: J CANAVAN
- Figure 17: DAVID BRIGGS
- Figure 19: Adapted from Crown copyright information supplied by the Met Office
- Figure 20: J CANAVAN